# ac uire





acQuire works in partnership with complementary technology companies for the benefit of our customers and a forward-thinking product.

Our GIM Suite software provides many connectivity options with our Technology Partner products now and into the future. It offers an integrated and open technology environment for our customers and partners.

## Connect with Us

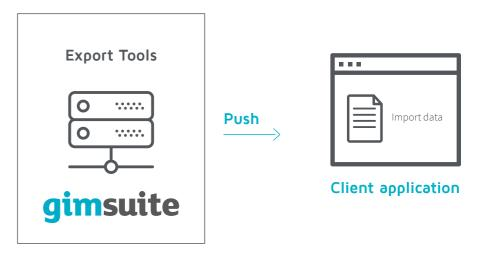
Use our desktop API (acQuireDirect) or export tools to efficiently transfer data from GIM Suite into specialist third-party applications for interpretation and analysis. Data can be transferred by two modes:

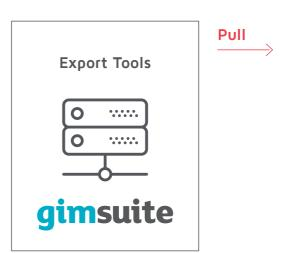
#### Push >>

GIM Suite makes it easy for our customers to output data in specific application data formats, through our export tools in the acQuire 4 workspace.

#### Pull <<

Our Technology Partners have access to the acQuireDirect API (application programming interface), so they can interface directly to GIM Suite in their third-party client application to "pull" the data. The benefit to users is that they get access to data without resorting to intermediate and manual file transfers.







Client application

## Interoperability Overview

	Company	Mode	
Client Application		Push	Pull
ArcGIS	Esri	✓	<b>✓</b>
DAP Data Management	Seequent	×	<b>✓</b>
Studio RM	Datamine	✓	<b>✓</b>
Deswik.CAD	Deswik	×	<b>✓</b>
Discover	Datamine	✓	<b>✓</b>
FME	Safe	×	<b>✓</b>
GEOVIA-GEMS	Dassault Systemes	<b>✓</b>	×
GOCAD and Geoscience ANALYST	Mira Geoscience	×	<b>✓</b>
IMDEX-ioGAS	IMDEX	×	<b>✓</b>
Isatis.NEO and Isatis	Geovariances	×	<b>✓</b>
Leapfrog Geo	Seequent	×	<b>✓</b>
MapInfo Pro	Precisely	<b>✓</b>	×
GeoEnSeren	Navstar Geomatics	×	<b>✓</b>

Company	Mode	
	Push	Pull
Micromine	<b>✓</b>	×
Hexagon Mining	<b>✓</b>	<b>✓</b>
Dassault Systemes	<b>✓</b>	<b>✓</b>
Seequent	<b>✓</b>	<b>✓</b>
Dassault Systemes	<b>✓</b>	<b>✓</b>
Seequent	<b>✓</b>	<b>✓</b>
Seequent	<b>✓</b>	<b>✓</b>
Maptek	<b>✓</b>	<b>✓</b>
Dept of Mines and Petroleum	<b>✓</b>	×
Advanced Logic Technology	<b>✓</b>	×
	Micromine  Hexagon Mining  Dassault Systemes  Seequent  Dassault Systemes  Seequent  Seequent  Maptek  Dept of Mines and Petroleum	CompanyPushMicromine✓Hexagon Mining✓Dassault Systemes✓Seequent✓Dassault Systemes✓Seequent✓Seequent✓Maptek✓Dept of Mines and Petroleum✓

## Smart Refresh Smart Refresh gives you a quick and simple way to ensure you're working with the most current data available. This feature is enabled in selected exports and third party applications. How Smart Refresh works Smart Refresh first checks to see if drillholes or point samples have been changed in GIM Suite since the last time a dataset was extracted. Then it refreshes changed data to the specific format of the third party application. This means you are always working with the latest information and save time by updating only changed data rather than the entire dataset.

## Technology partners currently using Smart Refresh

The following table outlines the partners and exports with Smart Refresh enabled:

		Mo	de
Product	Company	Push	Pull
Leapfrog Geo	Seequent	n/a	<b>✓</b>
GEOVIA-Surpac	Dassault Systemes	<b>✓</b>	×
GEOVIA-GEMS	Dassault Systemes	<b>✓</b>	n/a
ArcGIS	Esri	<b>✓</b>	<b>✓</b>
HxGN MinePlan	Hexagon Mining	<b>✓</b>	<b>✓</b>
Vulcan	Maptek	×	<b>✓</b>
GOCAD and Geoscience ANALYST	Mira Geoscience	n/a	<b>✓</b>
Mapinfo Pro	Precisely	✓	n/a

## Advanced Logic Technology



**Application:** WellCAD

Website: alt.lu

**Interoperability note:** Push requires a WellCAD automation licence.

**WellCAD** has been designed as a toolbox for well data and combines comprehensive display, editing and analysis capabilities in a single software solution.

For over 15 years WellCAD has provided support to the daily work of thousands of people dealing with borehole data. Add-on modules for Image & Structure Analysis, Multi Well Correlation and Digital Core Description complement WellCAD and thus make it an attractive solution for small scale companies as well as large multinational corporations.

#### Dassault Systemes



**Application:** Surpac, Minex, GEMS

Website: 3ds.com

**Surpac** is a geology and mine planning software, supporting open pit and underground operations and exploration projects.

**Minex** is an integrated, end-to-end mining software specifically designed for coal and other stratified deposits.

**GEMS** is a collaborative geology and mine planning solution.

#### Datamine



**Application:** Studio RM and Discover

Website: dataminesoftware.com

**Studio RM** Datamine's Studio product suite is an industry leading set of tools for resource and reserve evaluation, mine planning and design.

**Discover** is an Exploration focused product, assisting the exploration professional in their daily activities from data conversion, map making to field work.

**Isatis.neo** is a powerful, intuitive, and highly customizable geostatistics software solution. It provides easy access to an exclusive set of geostatistical and machine-learning techniques for geologists, mining engineers, and resource teams to deliver robust and accurate resource models and confidently make effective decisions.

## Department of Mines and Petroleum – Government of Western Australia



**Application:** Mineral Exploration Reporting – WA DepMin Format

Website: dasc.dmirs.wa.gov.au

**Interoperability note**: Department of Minerals version 4 format supported.

The Mineral Exploration Reporting format allows data to be exported in the specific file format to meet the reporting requirements of the Western Australian government.

#### Deswik



**Application:** Deswik.CAD

Website: deswik.com

**Deswik software:** Deswik software provides a fully integrated platform across the entire mining value chain, using the latest technologies in computing developments to deliver high performance across all mining sectors: underground and open pit mines, both coal and metal.

**Deswik.CAD (Design & solids modeling):** Designed by mining professionals, Deswik.CAD combines the visual power of a modern CAD engine with the efficient data management of a fully featured database, giving you the ability to display, analyze and report your data however you need to.

#### **ESRI**



**Application:** ArcGIS

**Nebsite**: esri.com

**Esri** develops geographic information systems (GIS) that function as an integral component in nearly every type of organisation.

## Hexagon Mining



**Application:** HxGN MinePlan

Website: hexagonmining.com/products/product-groups/hxgn-mineplan

**Interoperability note:** Export to HxGN MinePlan Local or Public cache supported.

**HxGN MinePlan** is a comprehensive modelling and mine planning software platform, offering integrated solutions for exploration, modelling, design, scheduling and production.

#### **IMDEX**



**Application:** IMDEX-ioGAS

**Website:** reflexnow.com/products/iogas

**ioGAS** performs visual analytics and applies advanced quantitative tools to deliver greater insight into data.

### Maptek



**Application:** Vulcan

Website: maptek.com/products/vulcan

**Vulcan** is a geological modelling and mine planning software that includes tools for resource and feasibility, mine design and planning, and scheduling applications.

#### Mira Geoscience



**Application:** GOCAD® Mining Suite and Geoscience ANALYST Pro

**Website**: mirageoscience.com/mining-industry-software

**GOCAD® Mining Suite** offers geological modelling software with an interactive 3D GIS spatial analysis and query environment. You can build and analyse integrated, quantitative, multi-disciplinary 3D earth models.

**Geoscience ANALYST** is a free standalone application that allows users to import, visualize, annotate, save, and distribute a multitude of 3D geoscience and mining data types and models. It is the ideal companion to a wide variety of 3D modelling packages. It has an intuitive and modern user interface that is geared toward rapid understanding of complex data. Geoscience ANALYST will quickly become your primary means of communicating and disseminating data, models, and the business decisions based on them.

## Precisely



**Application**: MapInfo Pro

Website: precisely.com/resource-center/productsheets/mapinfo-pro-v2023

**Mapinfo Pro** is a complete, desktop mapping solution for the geographic information system (GIS) analyst to visualize, analyze, edit, interpret, and output data — revealing relationships, patterns, and trends.

13

## Safe



Application: FME

**Website:** fme.safe.com/platform/#fme-form

**FME®** is a spatial data transformation technology that helps GIS professionals and organisations master their data interoperability challenges.

### Seequent



**Application:** DAP Server, Leapfrog Geo, Oasis montaj, Target, Target for ArcGIG

Website: seequent.com


**DAP Server** enables exploration organisations to efficiently catalogue, manage, deliver and visualise large, geospatial data.

**Leapfrog Geo** is an intuitive and highly visual workflow based solution that sets the standard in geological modelling.

**Oasis montaj** provides a scalable environment for efficiently importing, viewing, modelling, analysing and sharing a large volume of geophysical, geochemical and geological data.

**Target** is geology software for visualising, analysing and managing your drilling projects.

**Target for ArcGIS** is a geology mapping extension for Esri ArcGIS that simplifies the visualisation and analysis of drillhole and borehole geology data within ArcMap.





## We play well with others

Technology connectivity means it's easier for our customers to integrate data from third party solutions into GIM Suite workflows, providing a faster and more transparent data integration.

We currently have integrations with the following partners.

#### Corescan

**Application:** Coreshed **Website:** corescan.com.au

Corescan is a global services company specialising in the hyperspectral scanning, processing and analysis of drill core, rock chips and other geological samples.

The connection between GIM Suite and Coreshed's image library allows core imagery products to be accessed directly in the GIM Suite through a specialised database link.

The specialised link has been optimised for image streaming, allowing vast amounts of core imagery to be displayed interactively alongside numerical drillhole data. It is designed to operate in low bandwidth environments, allowing GIM Suite users to access core imagery from remote sites to head offices.



## Imago

Application: Imago

**Website:** seequent.com/products-solutions/imago

Imago is a cloud based image capture and management tool that allows geologists and engineers to view core tray, drilling chip and other geological images with high performance, purpose designed viewing tools.

The integration between GIM Suite and Imago allows high quality geoscientific images to be viewed directly in GIM Suite's web interface.



#### **IMDEX**

**Application:** IMDEXHUB-IQ

Website: reflexnow.com/imdexhub-iq

IMDEXHUB-IQ<sup>™</sup> provides secure access to validated data, seamlessly transmitted from a range of sub-surface instrumentation, analytical instruments and mobile form data inputs.

Data generated from Imdex Limited's sensors flow from the field directly into your GIM Suite database providing a fast and transparent data exchange.

Consistent and rich meta-data is included in the transfer, providing chain of custody information from the field to the database.

